CHAPTER 6: MAPS

- Map 1 Indices of Multiple Deprivation 2015
- Map 2 Distribution of Open Spaces
- Map 3 Borough Framework Map
- Map 4 Places North Borough Framework Map
- Map 5 Places East Borough Framework Map
- Map 6 Places South Borough Framework Map
- Map 7 Places West Borough Framework Map
- Map 8 Lines of Severance
- Map 9 Publicly Accessible Open Space (Excluding Water Space)
- Map 10 Access to all Parks above 1 ha (Tower Hamlets Local Parks) in 2017
- Map 11 Access to all Parks above 2 ha (Local Parks) in 2017
- Map 12 Access to all Parks above 20 ha (Major Parks) in 2017
- Map 13 Public Transport Accessibility Levels
- Map 14 Quality of Parks and Open Spaces Compared to Standards
- Map 15 Value of Parks and Open Spaces Compared to Standards
- Map 16 Sites of Importance for Nature Conservation
- Map 17 Access to all Parks above 1 ha (Tower Hamlets Local Parks) in 2030
- Map 18 Access to all Parks above 2 ha (Local Parks) in 2030
- Map 19 Access to all Parks above 20 ha (Major Parks) in 2030

Open Space Strategy 2017

Indices of Multiple Deprivation

Index of Multiple Deprivation (IMD) Decile (where 1 is most deprived 10% of LSOAs)

5-10 % most deprived areas

10-20 % most deprived areas

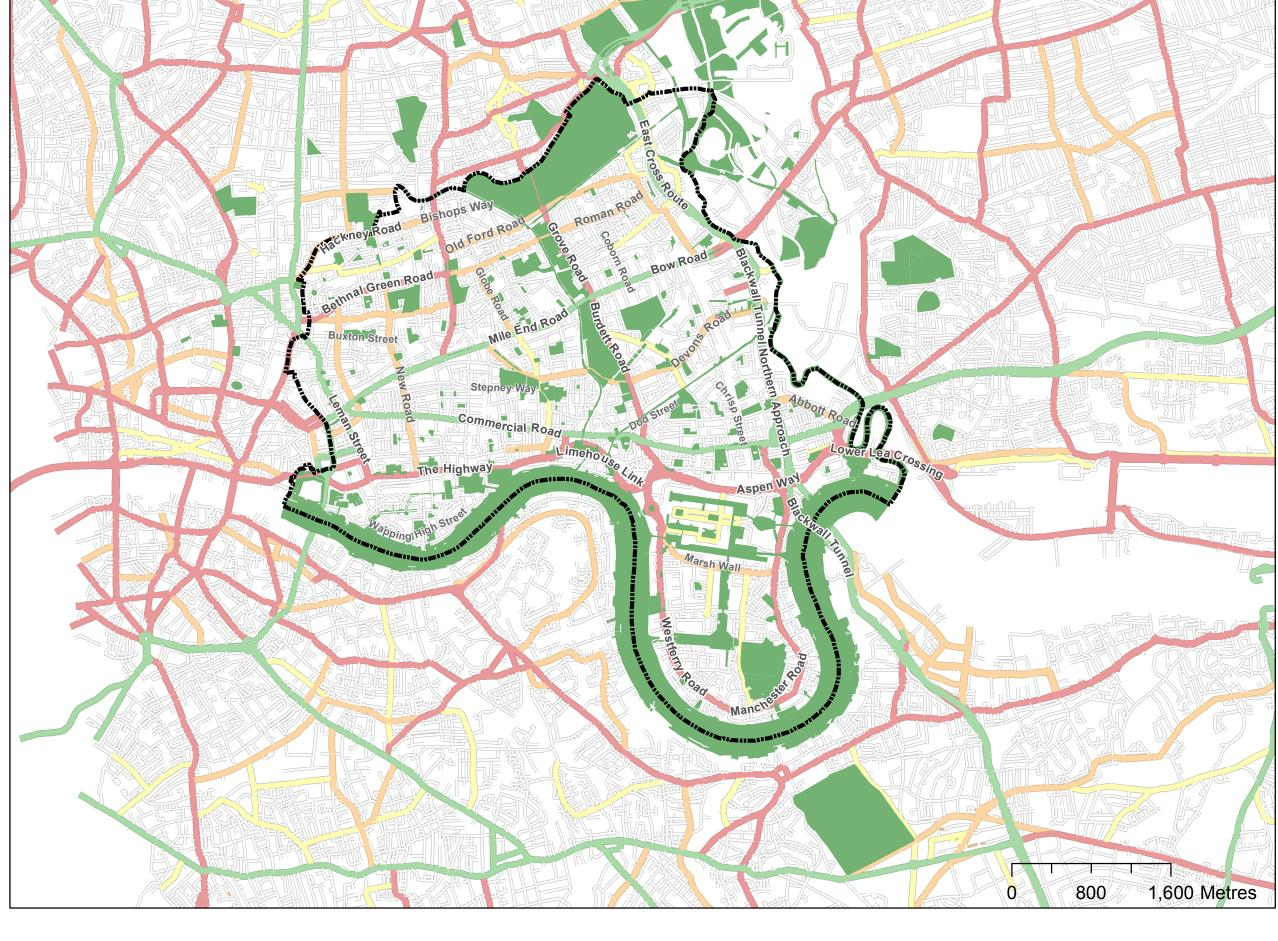
into account the people who live in each lower super output area and how they rank compared to other lower super output areas in the UK. It looks at the: Income, Employment, Health, Education, Housing and Access

Revised by Governance (LBTH) Jan 2017

Drawn by:	Checked by:	Revision:
WN	KO	TD
Map No: 1	Date: 26 Jan 2017	



1,600 Metres



Distribution of Open Spaces

Map No: 2



Open Spaces 2017

This map shows the distribution of open spaces in Tower Hamlets.

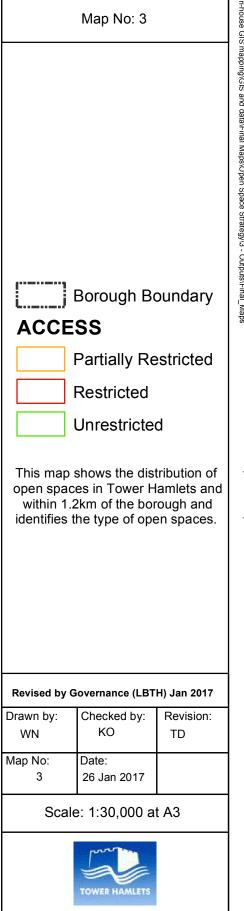
Open Spaces on this map include all open areas consisting of rivers, docks, canals and burial grounds etc. whether or not they are accessible to the public. This is in line with the wider definition of open spaces as contained in the Tower Hamlets Local Plan.

Revised by Governance (LBTH) Jan 2017

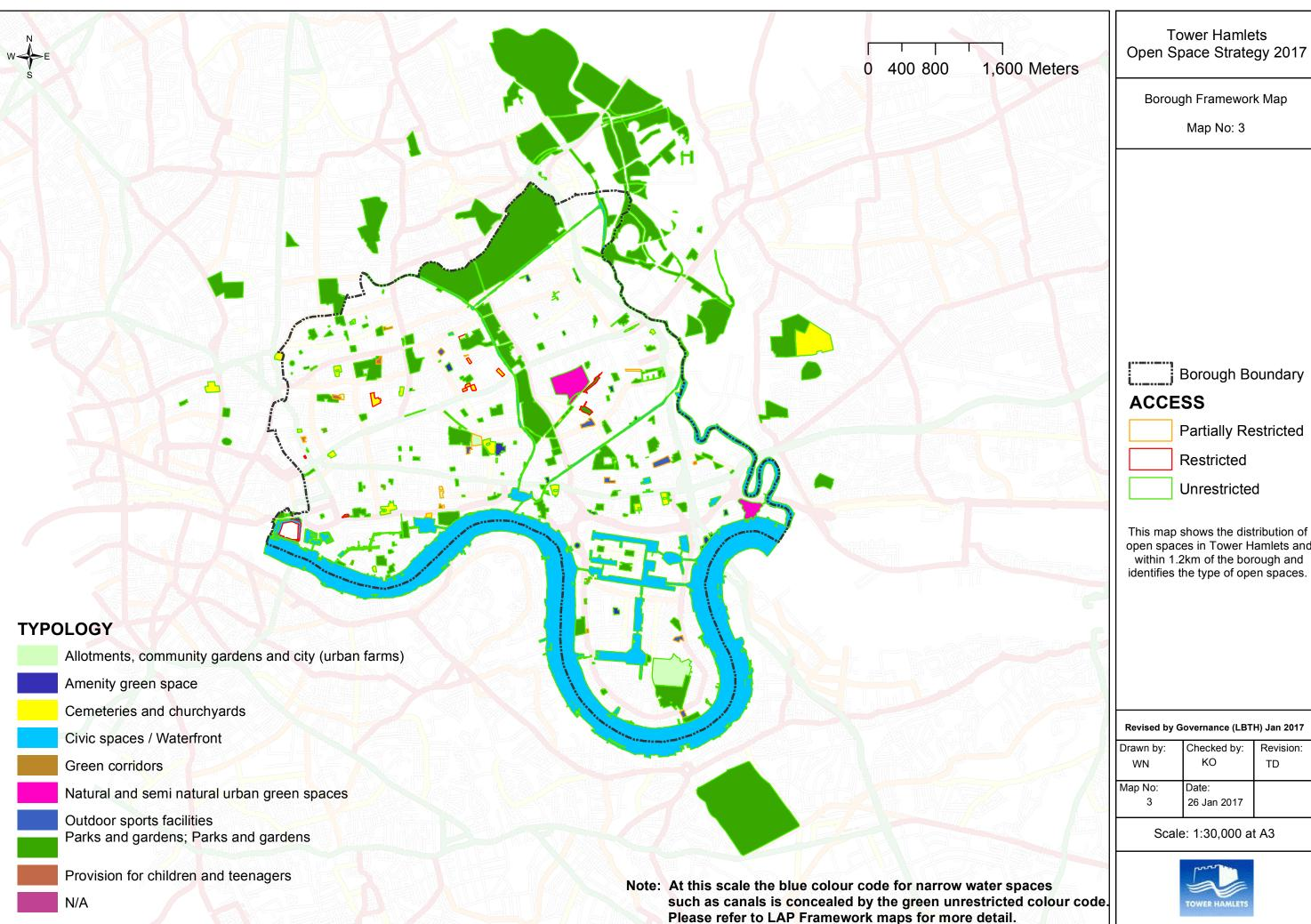
	Drawn by:	Checked by:	Revision:
	WN	KO	TD
	Map No:	Date:	
	2	26 Jan 2017	

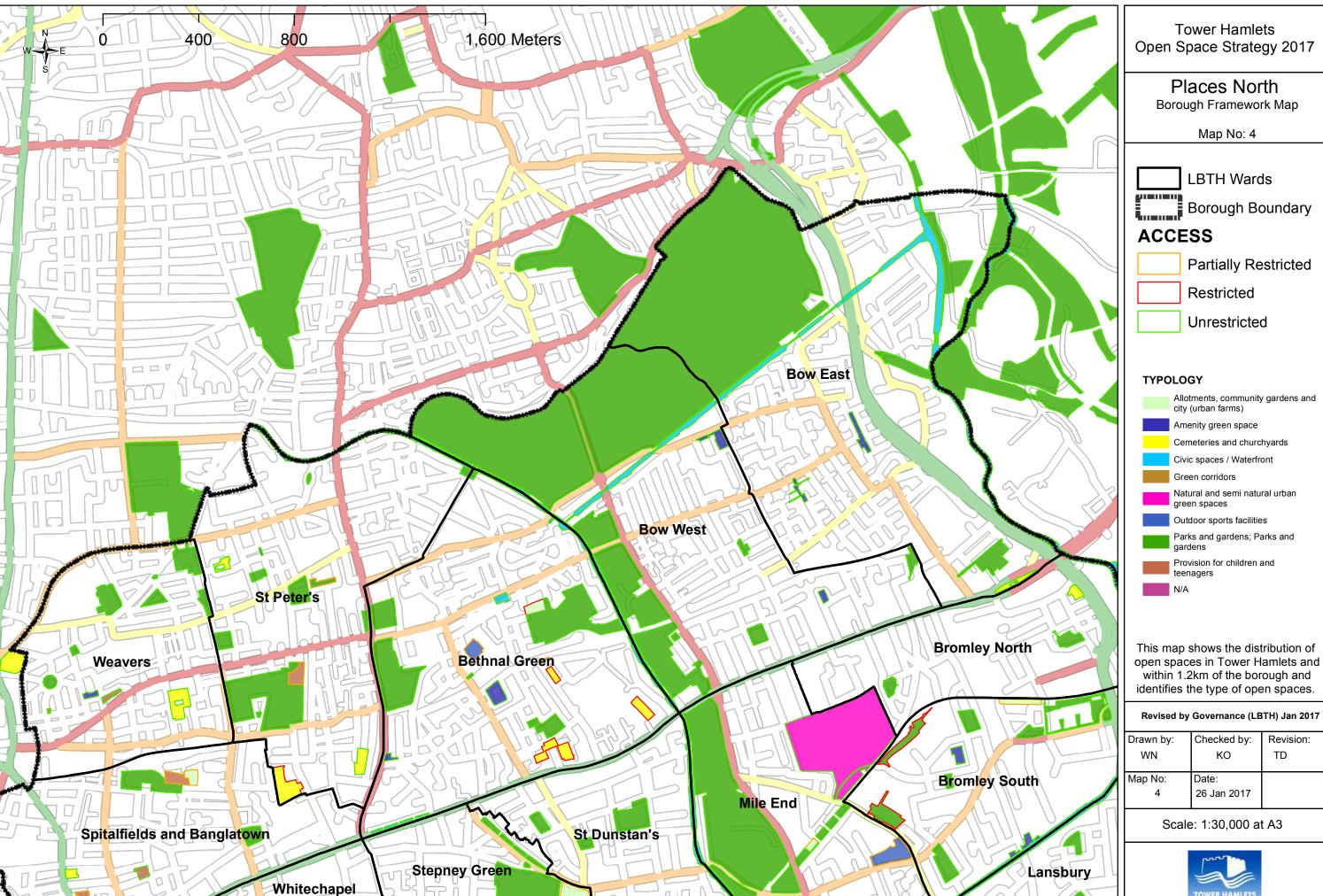






Tower Hamlets





Open Space Strategy 2017

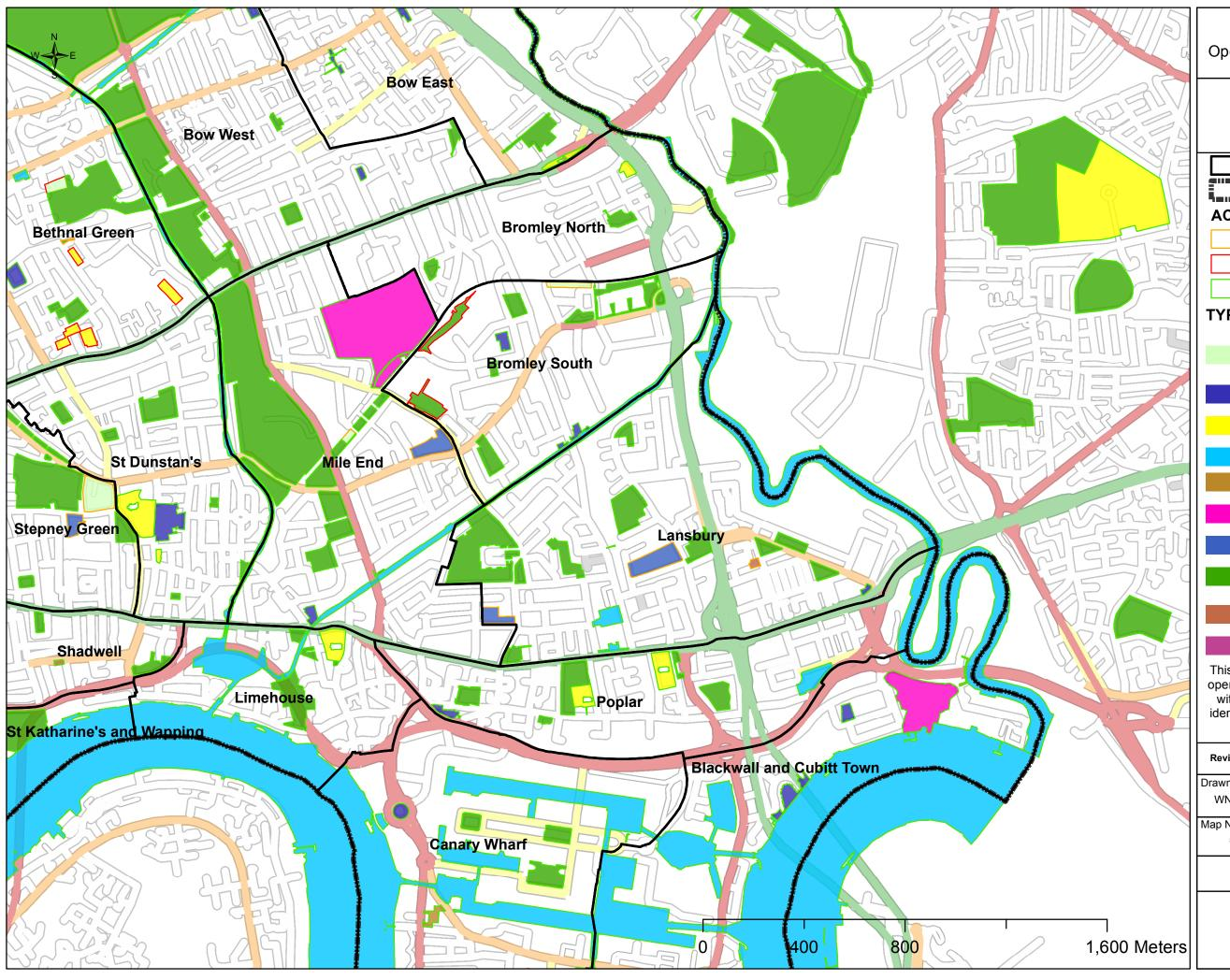
Partially Restricted

Allotments, community gardens and

This map shows the distribution of open spaces in Tower Hamlets and within 1.2km of the borough and

Drawn by:	Checked by:	Revision:
WN	KO	TD
Map No: 4	Date: 26 Jan 2017	





Places East

Borough Framework Map

Map No: 5

LBTH Wards

Borough Boundary

ACCESS

Partially Restricted

Restricted

Unrestricted

TYPOLOGY

Allotments, community gardens and city (urban farms)

Amenity green space

Cemeteries and churchyards

Civic spaces / Waterfront

Green corridors

Natural and semi natural urban green spaces

Outdoor sports facilities

Parks and gardens; Parks and gardens

Provision for children and teenagers

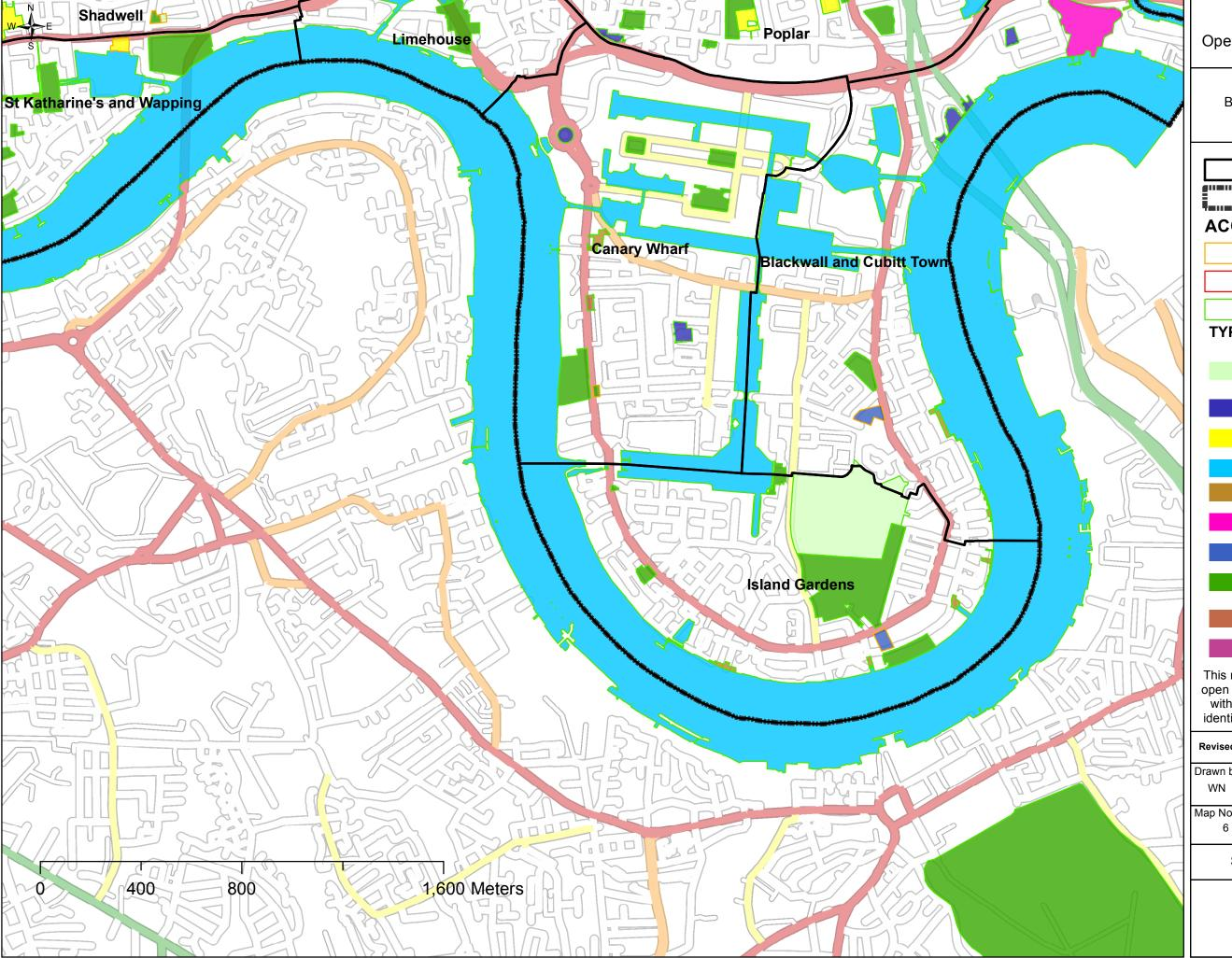
N/A

This map shows the distribution of open spaces in Tower Hamlets and within 1.2km of the borough and identifies the type of open spaces.

Revised by Governance (LBTH) Jan 2017

Drawn by:	Checked by:	Revision:
WN	KO	TD
Map No: 5	Date: 26 Jan 2017	





Places South

Borough Framework Map

Map No: 6



Borough Boundary

ACCESS

Partially Restricted

Restricted

Unrestricted

TYPOLOGY

Allotments, community gardens and city (urban farms)

Amenity green space

Cemeteries and churchyards

Civic spaces / Waterfront
Green corridors

Natural and semi natural urban green spaces

Outdoor sports facilities

Parks and gardens; Parks and gardens

Provision for children and teenagers

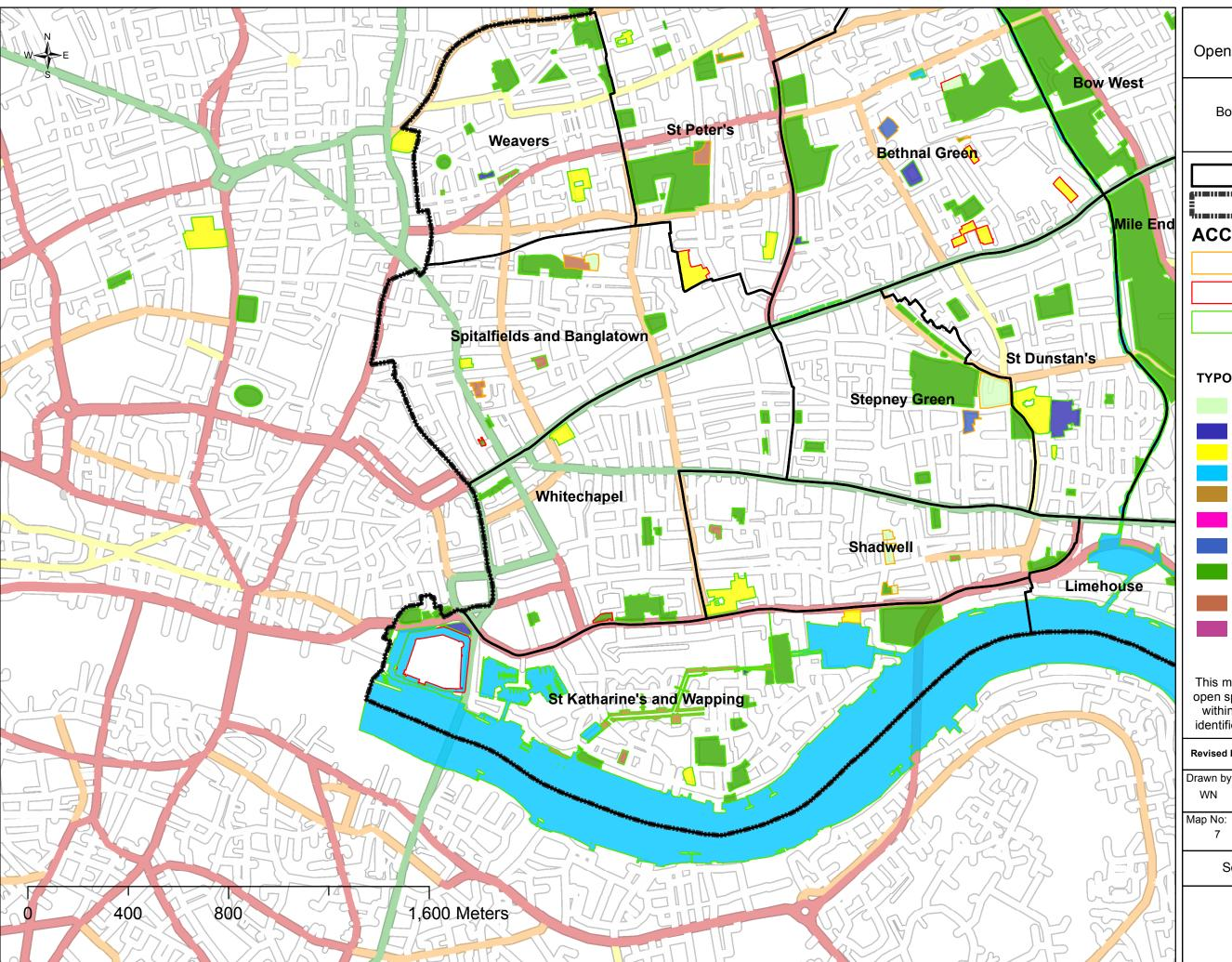
N/A

This map shows the distribution of open spaces in Tower Hamlets and within 1.2km of the borough and identifies the type of open spaces.

Revised by Governance (LBTH) Jan 2017

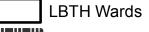
1	Drawn by:	Checked by:	Revision:
l	WN	KO	TD
1			
	Map No:	Date:	
I	6	26 Jan 2017	
1			





> Places West Borough Framework Map

> > Map No: 7



Borough Boundary

ACCESS

Partially Restricted

Restricted

Unrestricted

TYPOLOGY

Allotments, community gardens and city (urban farms)

Amenity green space

Cemeteries and churchyards

Civic spaces / Waterfront Green corridors

Natural and semi natural urban green spaces

Outdoor sports facilities

Parks and gardens; Parks and

Provision for children and

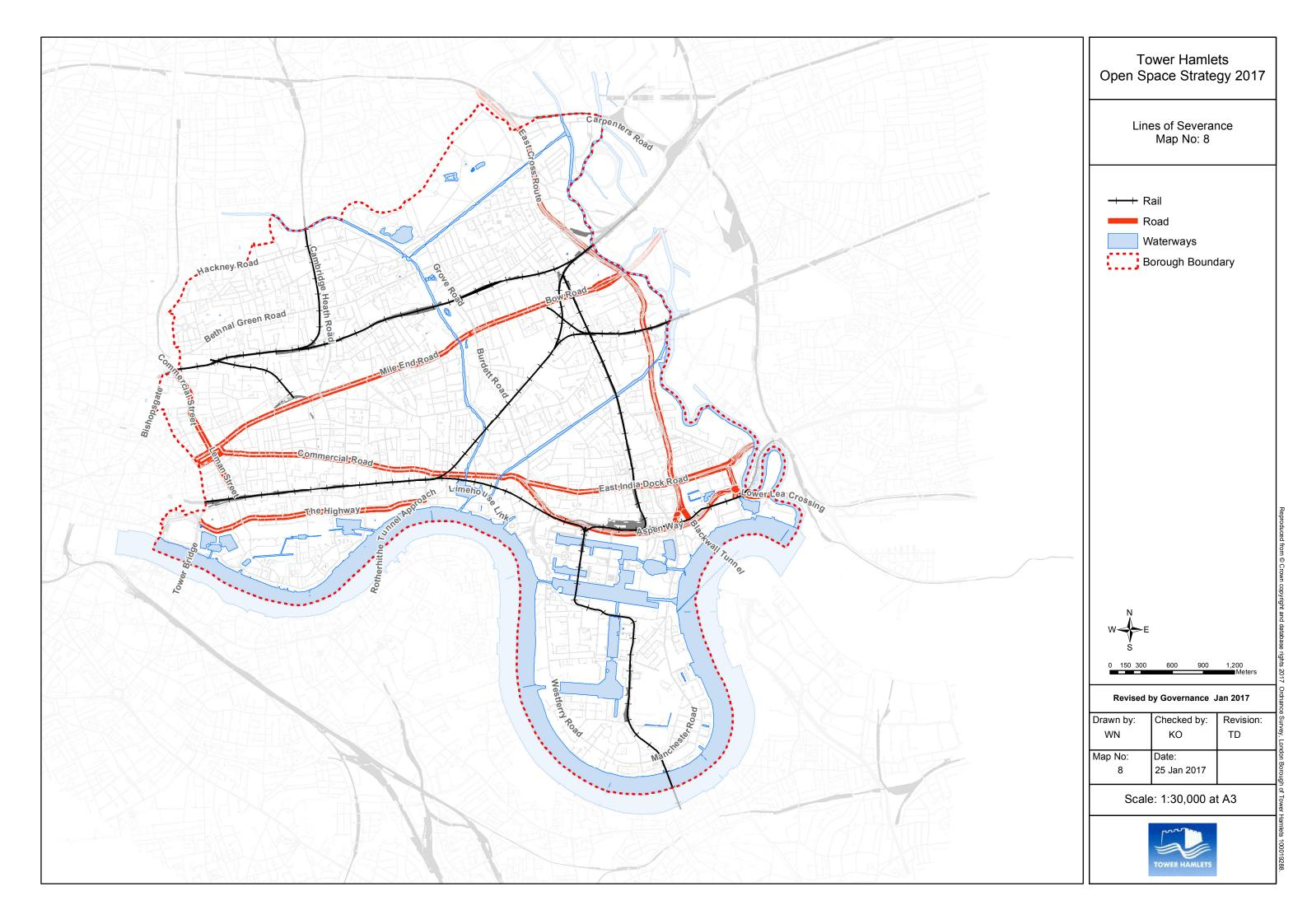
teenagers

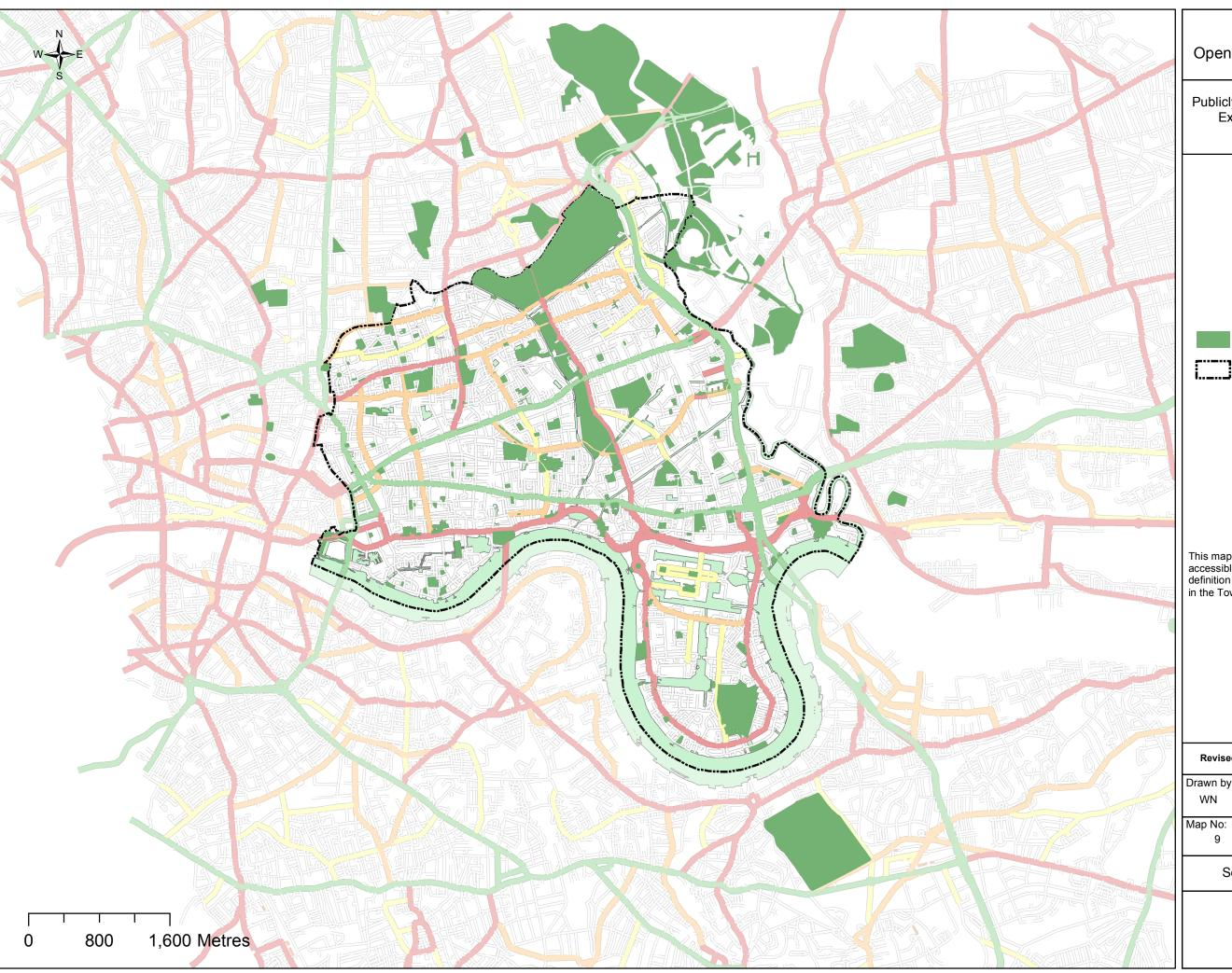
This map shows the distribution of open spaces in Tower Hamlets and within 1.2km of the borough and identifies the type of open spaces.

Revised by Governance (LBTH) Jan 2017

Drawn by:	Checked by:	Revision:	
WN	KO	TD	
Map No:	Date:		
7	26 Jan 2017		







Publicly Accessible Open Space Excluding Water Space Map No: 9

Publicly Accessible Open Spaces

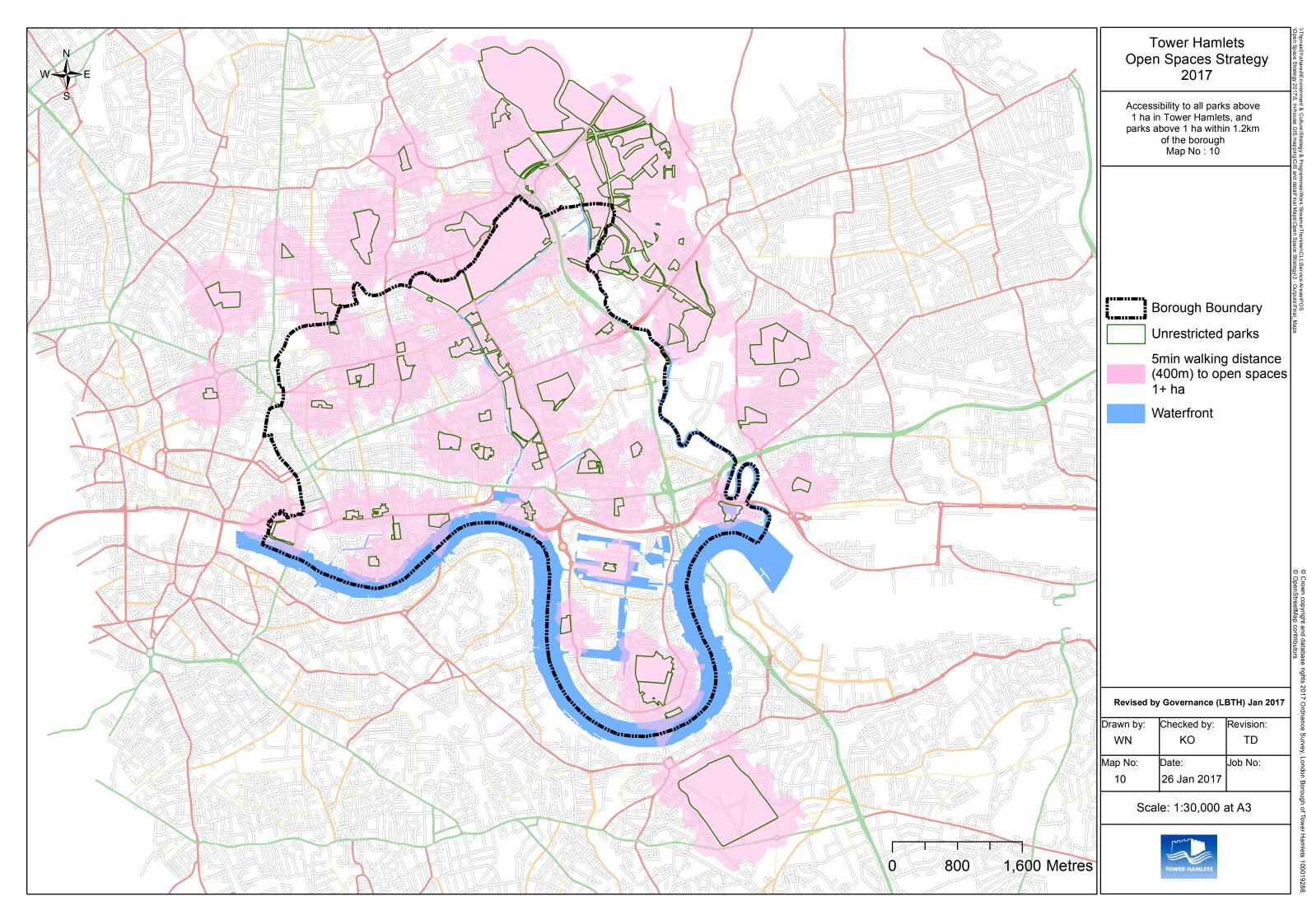
Borough Boundary

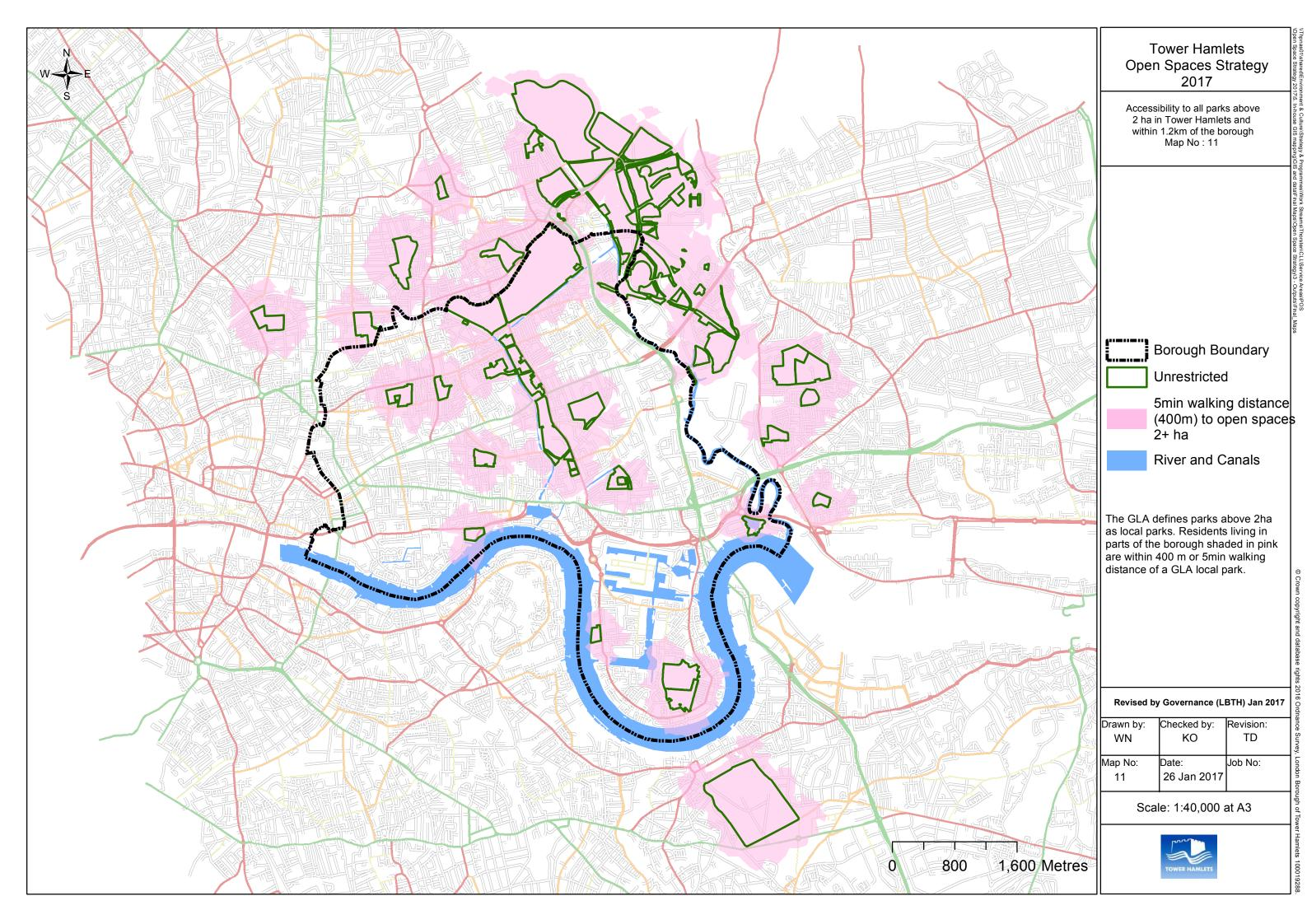
This map shows open spaces which are accessible to the public, according to the definition of publicly accessible contained in the Tower Hamlets Local Plan.

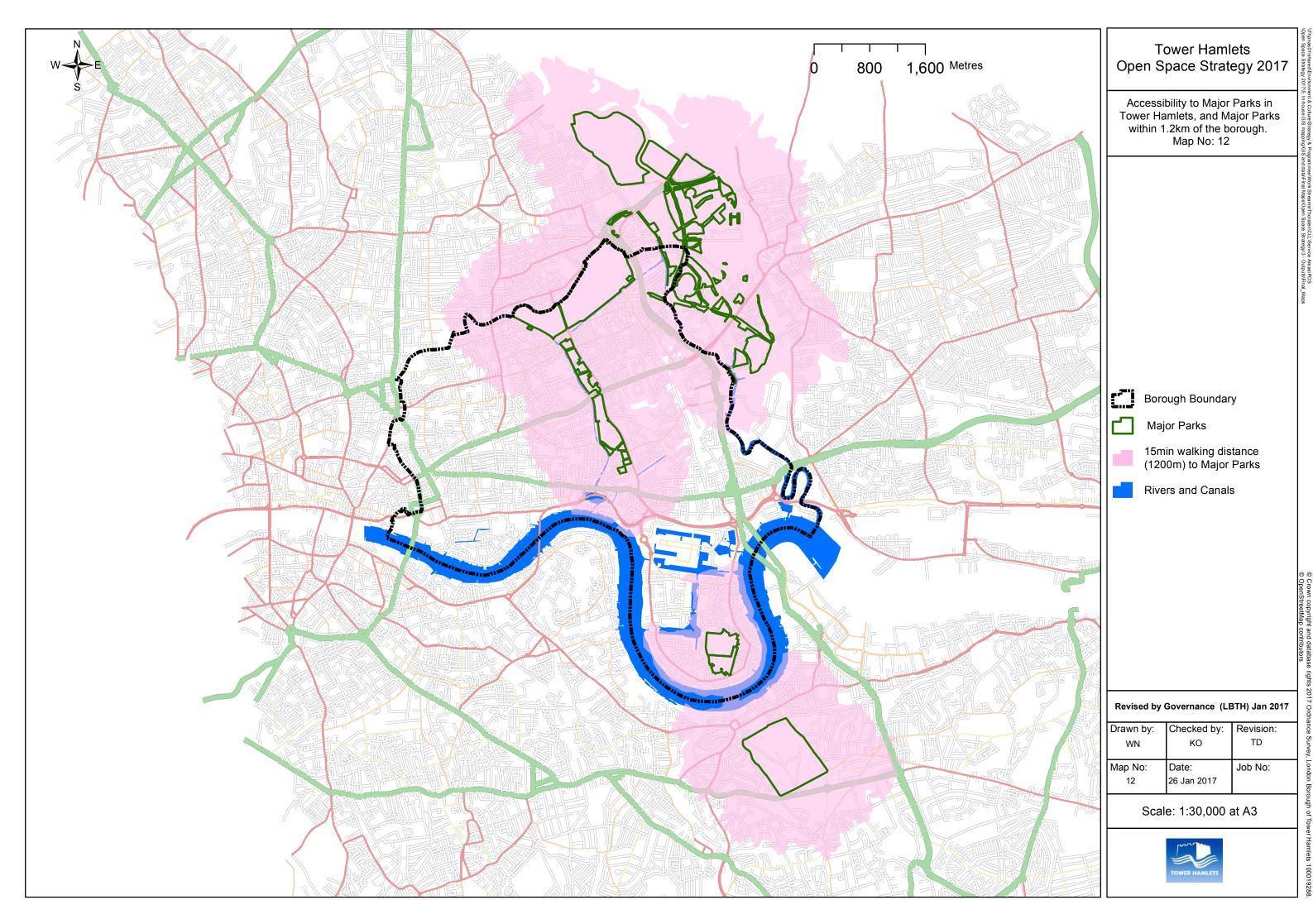
Revised by Governance (LBTH) Jan 2017

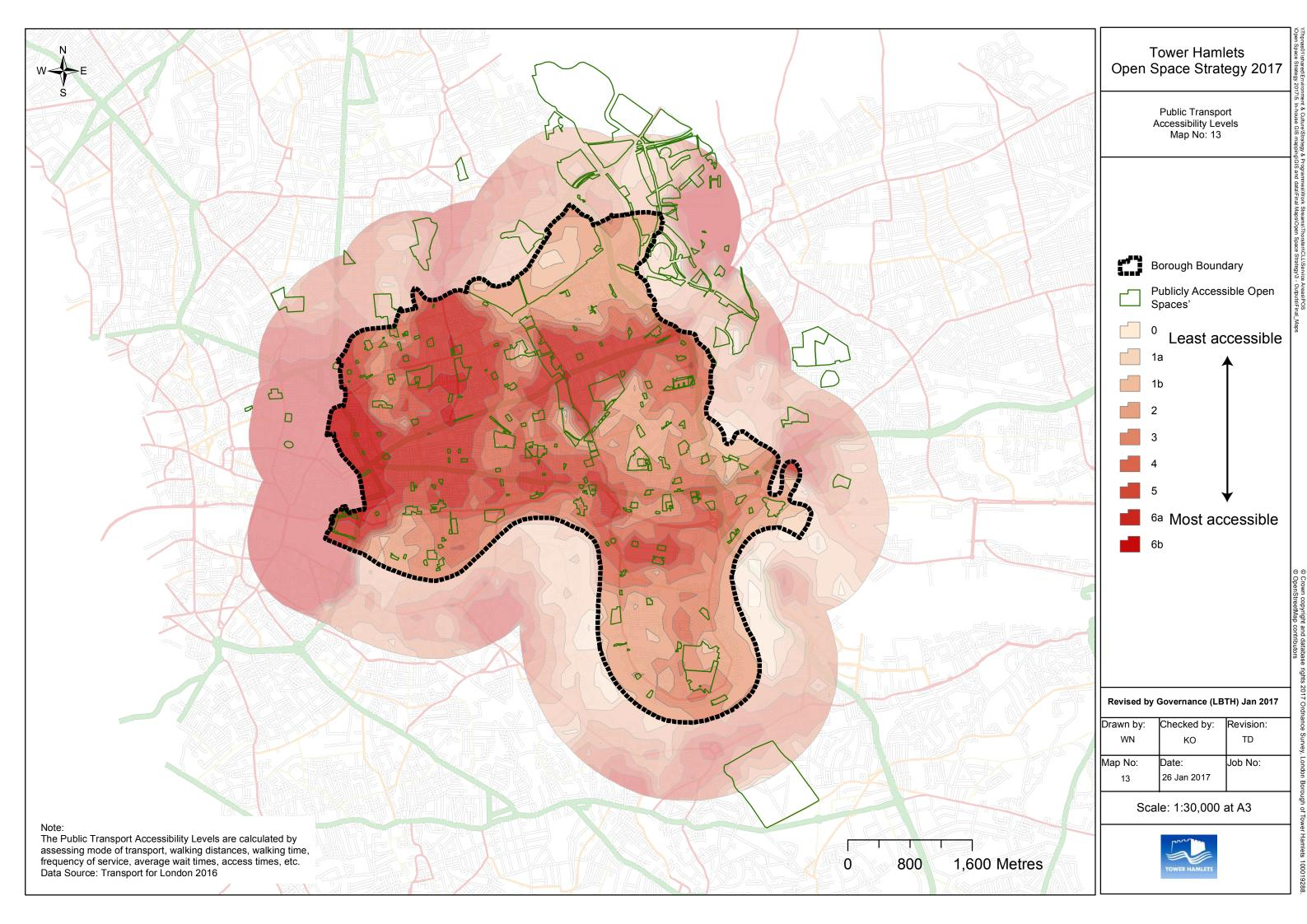
ı			
	Drawn by:	Checked by:	Revision:
	WN	KO	TD
l			
	Map No:	Date:	
	9	26 Jan 2017	
1			

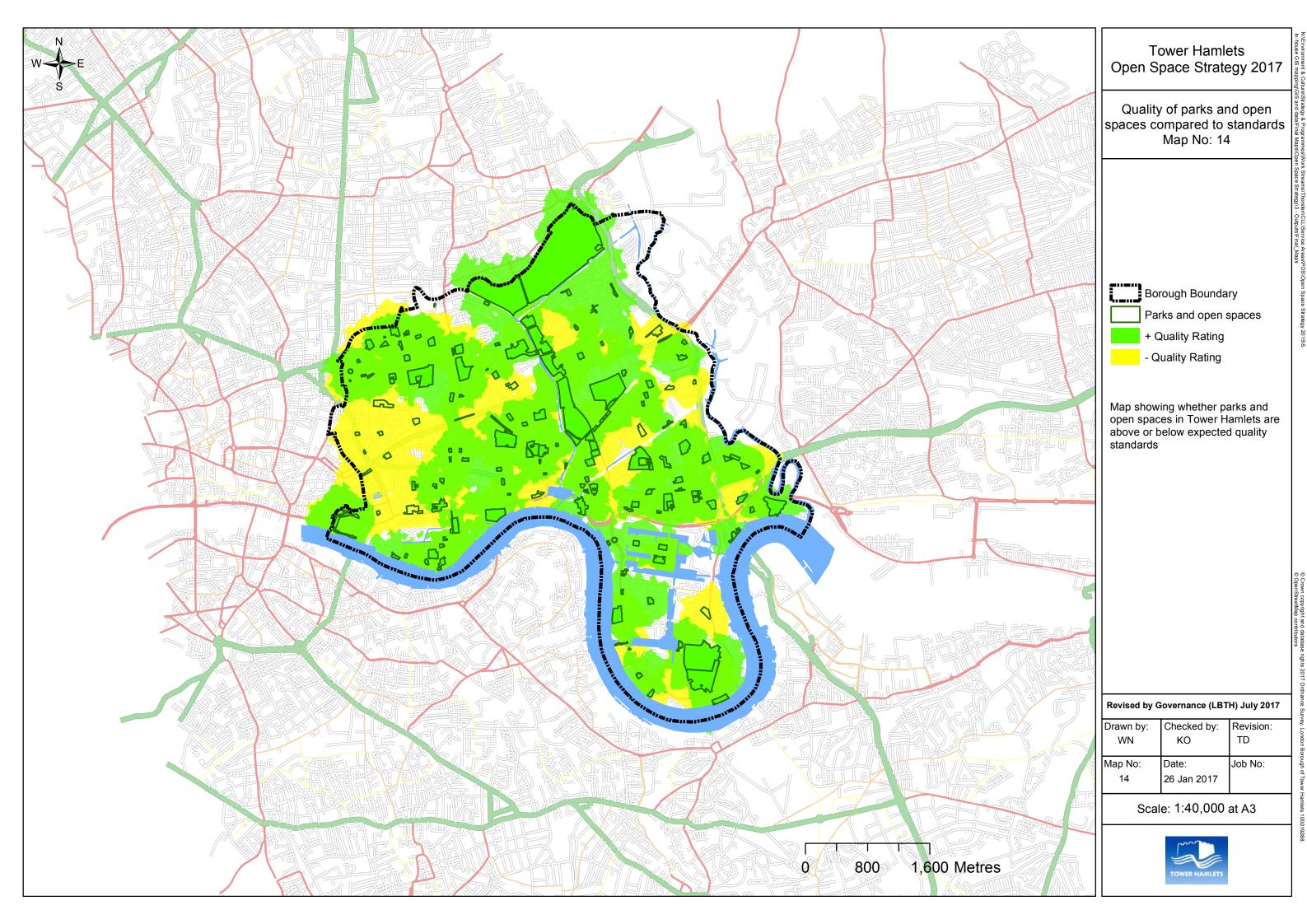


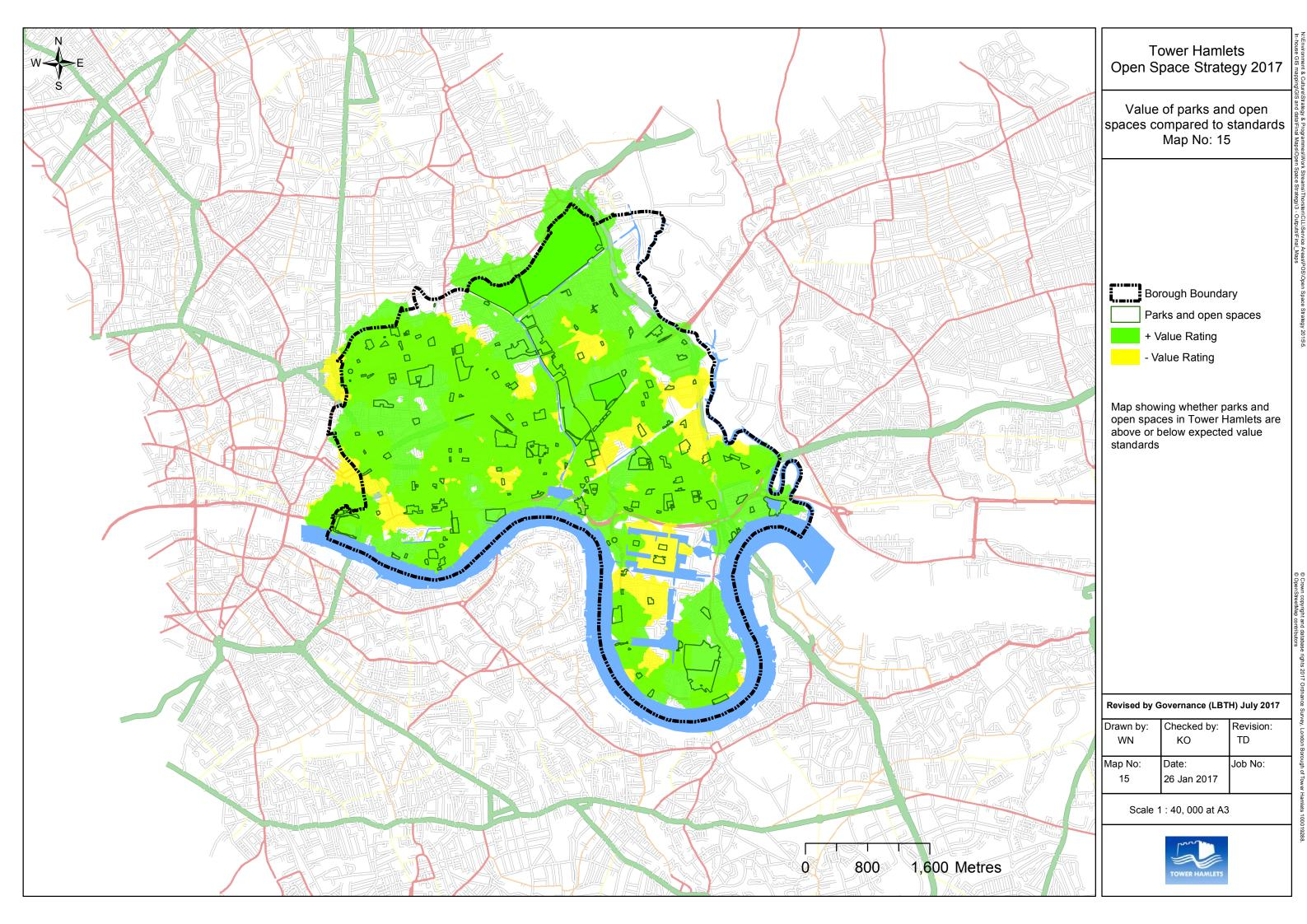












divided into two grades I & II.

Sites prefaced by "THL" are sites of Local Importance.

Tower Hamlets Open Space Strategy 2017

Sites of Importance for Nature Conservation Map No: 16

Tower Hamlets Borough Boundary

Sites of importance for Nature Conservation

Revised by Governance (LBTH) May 2017

1			
	Drawn by:	Checked by:	Revision:
	WN	ко	TD
	Map No:	Date:	
	16	25 Jan 2017	



